

This may/plan is illustrative only and all information should be independently verified on site before taking any action. Copyright Auckland Council. Boundary information from LINZ (Crown Copyright Reserved). Whilst due care has been taken, Auckland Council gives no warranty as to the accuracy and completeness of any information on this map/plan and accepts no liability for any error, omission or use of the information. Height datum: Auckland 1946.

Maungakiekie-Tamaki Election Sites


Existing Site

Scale @ A4 1:50000



Created: Tuesday, 19 April 2016,3:11:19 p.m.

(C-MT1) Almond Place / Panorama Road junction



This aerial photograph identifies a location which is specified as a Council-controlled place available for the display of election signs. Irrespective of any changes since the photo was taken, the yellow zone is a general indication where the signs can be placed subject to the controls of the Auckland Council and Auckland Transport <u>Te Ture ā-Rohe mo nga Tohu 2022</u> / Signs Bylaw 2022.

Conditions:

- This site has been identified as a closed landfill or potential closed landfill. Refer to the protocol for sign installation and removal in potentially contaminated sites, available on the website.
- This site has been identified as a V-Shaped sign site.

(C-MT2) Apirana Avenue / Merton Road / Line Road / Pt England Road junction




This aerial photograph identifies a location which is specified as a Council-controlled place available for the display of election signs. Irrespective of any changes since the photo was taken, the yellow zone is a general indication where the signs can be placed subject to the controls of the Auckland Council and Auckland Transport <u>Te Ture ā-Rohe mo nga Tohu 2022</u> / Signs Bylaw 2022.

Conditions:

- This site has been identified as a closed landfill or potential closed landfill. Refer to the protocol for sign installation and removal in potentially contaminated sites, available on the website.
- This site has been identified as a V-Shaped sign site in the south-western corner of the junction.
- Signs must be placed at least 3m from the kerb block.


(C-MT3) Beachcroft Avenue / Normans Hill Road junction




(C-MT4A) Captain Springs Road



(C-MT5) Great South Road



(C-MT6) Hillside Road



This aerial photograph identifies a location which is specified as a Council-controlled place available for the display of election signs. Irrespective of any changes since the photo was taken, the yellow zone is a general indication where the signs can be placed subject to the controls of the Auckland Council and Auckland Transport <u>Te Ture ā-Rohe mo nga Tohu 2022</u> / Signs Bylaw 2022.

Condition:

• This site has been identified as a V-Shaped sign site.

(C-MT7) St Heliers Bay Road



This aerial photograph identifies a location which is specified as a Council-controlled place available for the display of election signs. Irrespective of any changes since the photo was taken, the yellow zone is a general indication where the signs can be placed subject to the controls of the Auckland Council and Auckland Transport <u>Te Ture ā-Rohe mo nga Tohu 2022</u> / Signs Bylaw 2022.

Conditions:

This site has been identified as a V-Shaped sign site.

(C-MT8) Line Road / Farringdon Street junction



(C-MT9) Mount Wellington Highway



(C-MT10) Neilson Street



This aerial photograph identifies a location which is specified as a Council-controlled place available for the display of election signs. Irrespective of any changes since the photo was taken, the yellow zone is a general indication where the signs can be placed subject to the controls of the Auckland Council and Auckland Transport <u>Te Ture ā-Rohe mo nga Tohu 2022</u> / Signs Bylaw 2022.


Condition:

 This site has been identified as a closed landfill or potential closed landfill. Refer to the protocol for sign installation and removal in potentially contaminated sites, available on the website.

Note:

• There is no on-street parking in the immediate vicinity of this site.

(C-MT13) Tripoli Road



(C-MT14) West Tamaki Road

