

Scale @ A4 1:50000

Suspended Site Auckland Council

Created: Thursday, 24 December 2015,10:21:01 a.m.

# (S-P1) Alfriston Road



This aerial photograph identifies a location which is specified as a Council-controlled place available for the display of election signs. Irrespective of any changes since the photo was taken, the yellow zone is a general indication where the signs can be placed subject to the controls of the Auckland Council and Auckland Transport <u>Te Ture ā-Rohe mo nga Tohu</u> 2022 / Signs Bylaw 2022.

Conditions:

• This site has been identified as a V-shaped sign site.

#### (S-P2) Elliot Street




This aerial photograph identifies a location which is specified as a Council-controlled place available for the display of election signs. Irrespective of any changes since the photo was taken, the yellow zone is a general indication where the signs can be placed subject to the controls of the Auckland Council and Auckland Transport <u>Te Ture ā-Rohe mo nga Tohu</u> 2022 / Signs Bylaw 2022.

#### Conditions:

- This site has been identified as a closed landfill or potential closed landfill. Refer to the protocol for sign installation and removal in potentially contaminated sites, available on the website.
- This site has been identified as a V-shaped sign site.

# (S-P3) Great South Road (1 of 6)




This aerial photograph identifies a location which is specified as a Council-controlled place available for the display of election signs. Irrespective of any changes since the photo was taken, the yellow zone is a general indication where the signs can be placed subject to the controls of the Auckland Council and Auckland Transport <u>Te Ture ā-Rohe mo nga Tohu</u> 2022 / Signs Bylaw 2022.

Conditions:

• Signs must be placed to face eastbound traffic exiting South Street.

# (S-P4) Great South Road (2 of 6)






# (S-P5) Great South Road (3 of 6) – SUSPENDED

This site has been suspended for the Local Body Election in 2022 due to the location being used for the storage of construction materials.

## (S-P6) Great South Road (4 of 6)



## (S-P7) Great South Road (5 of 6)



# (S-P8) Great South Road (6 of 6)



## (S-P10A) Hingaia Road



This aerial photograph identifies a location which is specified as a Council-controlled place available for the display of election signs. Irrespective of any changes since the photo was taken, the yellow zone is a general indication where the signs can be placed subject to the controls of the Auckland Council and Auckland Transport <u>Te Ture ā-Rohe mo nga Tohu</u> 2022 / Signs Bylaw 2022.

Conditions:

- Signs must be placed at least 3 m adjacent from footpath so that it's not blocking the existing sign.
- Signs must not be similar to or the same as any traffic control device in its shape and colour, or liable to be mistaken for a traffic control device.
- Signs must be at least 20m from the intersection
- Signs must not exceed 3m from ground level and the bottom edge must not be less than 0.5m from ground level.



## (S-P11) Hingaia Road / Oakland Road junction

This aerial photograph identifies a location which is specified as a Council-controlled place available for the display of election signs. Irrespective of any changes since the photo was taken, the yellow zone is a general indication where the signs can be placed subject to the controls of the Auckland Council and Auckland Transport <u>Te Ture ā-Rohe mo nga Tohu</u> 2022 / Signs Bylaw 2022.

Conditions:

• Signs must be placed at least 5m from the carriageway.

#### (S-P13) Marne Road





(S-P14) Mill Road / Walters Road / Cosgrave Road junction

## (S-P15) Onslow Road



## (S-P16) Porchester Road



### (S-P17) Settlement Road





# (S-P18) Settlement Road / Dominion Road junction

#### (S-P19) Short Street



#### (S-P20) Walter Strevens Drive / Emory Drive junction



# (S-P21) Airfield Road / Porchester Road junction



This aerial photograph identifies a location which is specified as a Council-controlled place available for the display of election signs. Irrespective of any changes since the photo was taken, the yellow zone is a general indication where the signs can be placed subject to the controls of the Auckland Council and Auckland Transport <u>Te Ture ā-Rohe mo nga Tohu</u> 2022 / Signs Bylaw 2022.

Condition:

• Signs must be placed at least 5m away from the road seal.