

should be independently verified on site before taking any action. Copyright Auckland Council. Boundary information from LINZ (Crown Copyright Reserved). Whilst due care has been taken, Auckland Council gives no warranty as to the accuracy and completeness of any information on this map/plan and accepts no liability for any error, omission or use of the information. Height datum: Auckland 1946.

Henderson-Massey election sites





Scale @ A4 1:50000



Created: Monday, 18 April 2016,5:11:12 p.m.

(W-HM1) Awaroa Road (1 of 2)



(W-HM2) Awaroa Road (2 of 2)




(W-HM3) Border Road



(W-HM4) Central Park Drive (1 of 2)



(W-HM5) Central Park Drive (2 of 2)



(W-HM6) Corban Avenue



This aerial photograph identifies a location which is specified as a Council-controlled place available for the display of election signs. Irrespective of any changes since the photo was taken, the yellow zone is a general indication where the signs can be placed subject to the controls of the Auckland Council and Auckland Transport <u>Te Ture ā-Rohe mo nga Tohu</u> 2022 / Signs Bylaw 2022.

Conditions:

- This site has been identified as a V-shaped sign site.
- Signs must be placed a minimum of 10m from the Enterprise Drive intersection.

(W-HM8) Don Buck Road



(W-HM9) Don Buck Road / Glen Road / Woodside Road junction



This aerial photograph identifies a location which is specified as a Council-controlled place available for the display of election signs. Irrespective of any changes since the photo was taken, the yellow zone is a general indication where the signs can be placed subject to the controls of the Auckland Council and Auckland Transport <u>Te Ture ā-Rohe mo nga Tohu 2022 / Signs Bylaw 2022</u>.

Conditions:

• There must be a minimum of 5 metres clearance from the kerb on Don Buck Road.

(W-HM12) Glen Road (1 of 2)



(W-HM13) Glen Road (2 of 2)



This aerial photograph identifies a location which is specified as a Council-controlled place available for the display of election signs. Irrespective of any changes since the photo was taken, the yellow zone is a general indication where the signs can be placed subject to the controls of the Auckland Council and Auckland Transport <u>Te Ture ā-Rohe mo nga Tohu</u> 2022 / Signs Bylaw 2022.

Condition:

• Signs must be placed at least 2m from the kerb block.

(W-HM14) Glendene Avenue



(W-HM16) Great North Road (1 of 2)



(W-HM18) Gunner Drive



(W-HM19) Harvest Drive



(W-HM20) Henderson Valley Road (1 of 2)



This aerial photograph identifies a location which is specified as a Council-controlled place available for the display of election signs. Irrespective of any changes since the photo was taken, the yellow zone is a general indication where the signs can be placed subject to the controls of the Auckland Council and Auckland Transport <u>Te Ture ā-Rohe mo nga Tohu 2022 / Signs Bylaw 2022</u>.

Condition:

 This site has been identified as a closed landfill or potential closed landfill. Refer to the protocol for sign installation and removal in potentially contaminated sites, available on the website.

(W-HM21) Henderson Valley Road (2 of 2)



This aerial photograph identifies a location which is specified as a Council-controlled place available for the display of election signs. Irrespective of any changes since the photo was taken, the yellow zone is a general indication where the signs can be placed subject to the controls of the Auckland Council and Auckland Transport <u>Te Ture ā-Rohe mo nga Tohu 2022 / Signs Bylaw 2022</u>.

Condition:

 This site has been identified as a closed landfill or potential closed landfill. Refer to the protocol for sign installation and removal in potentially contaminated sites, available on the website.

(W-HM22) Hillwell Drive



(W-HM23) Hobsonville Road




This aerial photograph identifies a location which is specified as a Council-controlled place available for the display of election signs. Irrespective of any changes since the photo was taken, the yellow zone is a general indication where the signs can be placed subject to the controls of the Auckland Council and Auckland Transport <u>Te Ture ā-Rohe mo nga Tohu 2022 / Signs Bylaw 2022</u>.

Condition:

 Signs must be placed at least 3m from the edge of the kerb block and from the driveway.

(W-HM24) Keegan Drive



(W-HM25) Lincoln Road



(W-HM26) Luckens Road / Moire Road junction



This aerial photograph identifies a location which is specified as a Council-controlled place available for the display of election signs. Irrespective of any changes since the photo was taken, the yellow zone is a general indication where the signs can be placed subject to the controls of the Auckland Council and Auckland Transport <u>Te Ture ā-Rohe mo nga Tohu 2022 / Signs Bylaw 2022</u>.

Condition:

• A clear zone of 5 metres minimum must be kept from the kerb on Luckens Road.

(W-HM27) Matipo Road



(W-HM29) Metcalfe Road / Munroe Road junction




This aerial photograph identifies a location which is specified as a Council-controlled place available for the display of election signs. Irrespective of any changes since the photo was taken, the yellow zone is a general indication where the signs can be placed subject to the controls of the Auckland Council and Auckland Transport <u>Te Ture ā-Rohe mo nga Tohu 2022 / Signs Bylaw 2022</u>.


Condition:

- There must be a minimum of 8 metres clearance from the kerb on Metcalfe Road.
- This site has been identified as a V-shaped sign site.

(W-HM30) Millbrook Road (1 of 2)



(W-HM32) Moire Road (1 of 2)



(W-HM34) Oreil Avenue



(W-HM35) Pooks Road

