

NOT TO SCALE

Aerial photograph might not reflect recent changes.


Page 1 of 1

Castledine Crescent and Apirana Avenue intersection, Glen Innes

**Broken Yellow Lines** 

Date: 30/11/2023 For Information



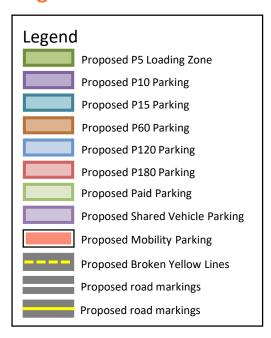


# **YOUR TOOLS:**


**North Sign:** 



### Legend:







Street Name

### **Title Box:**



## Do you have 2 pages? Please use:

Draw Line: Refer to pg X

## **Excerpt from Checklist:**

### Standard drawing features

- 1. Drawing is A4 (to accompany A4 letter)
- 2. Drawing includes north sign in top right corner
- 3. Drawing includes title box

- 4. Drawing includes road names
- · Road names are legible, and spelling is correct
- 5. Drawing includes property numbers and boundaries

#### **Composition and layout**

- 1. Drawing fills the A4 as much as possible
- 2. Aerial background image is a plane view (ie. "birds eye view")
- 3. Affected geographic area is shown in centre of drawing
- 4. Affected geographic area is shown in context so that full extent of new elements or features are clear
- 5. New elements or features do not appear cropped or covered by title box, legend or page margins
- 6. Multiple drawings include join lines

#### Legend, labels and symbols

- 1. Drawing only shows what the final design will look like (ie. do not show existing features that will be removed)
- 2. Legend includes all elements shown in drawing
- 3. Legend excludes extraneous elements that are not shown in drawing
- 4. Labels are only used when shifting or removing an element (ie. "We proposed to move the existing bus stop to this location")
- 5. Symbols or icons are legible
- 6. Drawing only includes features or elements discussed
- 7. External Informs: 'For Information' (instead of 'For Consultation') and ensure 'propose' language is removed.

#### Colours

- 1. Colours match actual elements (ie. broken yellow lines are yellow, cycle lanes are green)
- 2. Existing road markings are black
- 3. New road markings are white